Environmental Protection (Darling Range Bauxite Mining Proposals) Exemption Order 2023

Alcoa Monthly Report
Clause 10



Monthly Reporting Dashboard – Page 1



Section 1 – Clause 6 Drainage Incidents


Drainage Incidents		Turbidity Data			
Site	No. Events (Apr-24)	Site	No. Active Monitors	No. Events (Apr-24)	
Huntly	0	Huntly	32	0	
Willowdale	0	Willowdale	2	0	
Total	0	Total	34	0	

- Alcoa has provided the raw turbidity monitoring data to the CEO as required by Clause 10(2)(b) of the Environmental Protection (Darling Range Bauxite Mining Proposals)
 Exemption Order 2023. Publication of the raw data has been deferred.
- · WDL Turbidity monitors refers to Section 6 areas only.

Section 2 – Clause 10 2(c) (i) Production and Exploration Summary						
Production (HUN and WDL)	Month (Apr-24)	YTD (CY)	Limit	Status		
Production Tonnes Huntly	1.8	7.5				
Production Tonnes Willowdale	0.8	3.3				
Total Bauxite Production Tonnes	2.6	10.8	38 MT			
Exploration	Month (Apr-24)	YTD (CY)	Limit	Status		

7.355

29,468



Section 3 Clause 10 2(c) (i) and Clause 10 2(c) (iii) Activities Summary and Forecast

	April 2024		May 2024		June 2024				
Area	*Cleared	Stabilised	Seeded	*Clearing	Stabilised	Seeded	*Clearing	Stabilised	Seeded
Huntly									
Total HUN Mine Disturbance Footprint (ha)	0	18.2	104.7	20	0	83.8	45	0	0
Willowdale									
Total WDL mine disturbance footprint (ha)	0	0	25.4	0	0	38.1	0	0	0

Total Exploration Holes

Definitions

105.000

- Cleared disturbance to native vegetation and other flora
- Stabilised—in relation to an area that has been disturbed, means carry out landscaping, ripping and other appropriate operations to prevent erosion of sediment, promote infiltration and manage surface water runoff
- Seeded landform established and seeding complete

^{*} Clearing only considers completed hectares

Monthly Reporting Dashboard – Page 2



Section 4 – Clause 2(c) (ii)
Activities Ceased during the Period for Huntly

Avaa	April 2024				
Area	Haul Roads ^(a)	Infrastructure (b)	Mining		
Within 1km Reservoir (ha)	0	0	0		
Serpentine Pipehead Dam Catchment (ha)	0	0	0		
Within RPZ and >16% average slope (ha)	0	0	0		
Within 10m of BC nesting/significant trees (ha)	0	0	0		

Definitions

- (a) Haul roads includes road infrastructure
- **(b)** Infrastructure Includes drainage control, mining and monitoring infrastructure

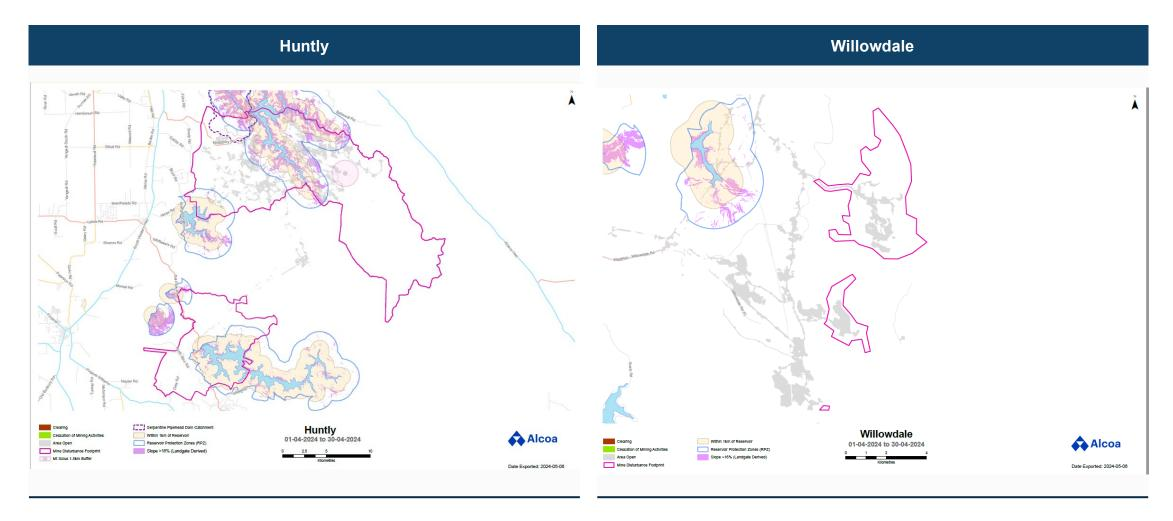
None this period

Maps for Willowdale

Cessation of mining activities in the above-mentioned areas is not applicable to the Willowdale mine

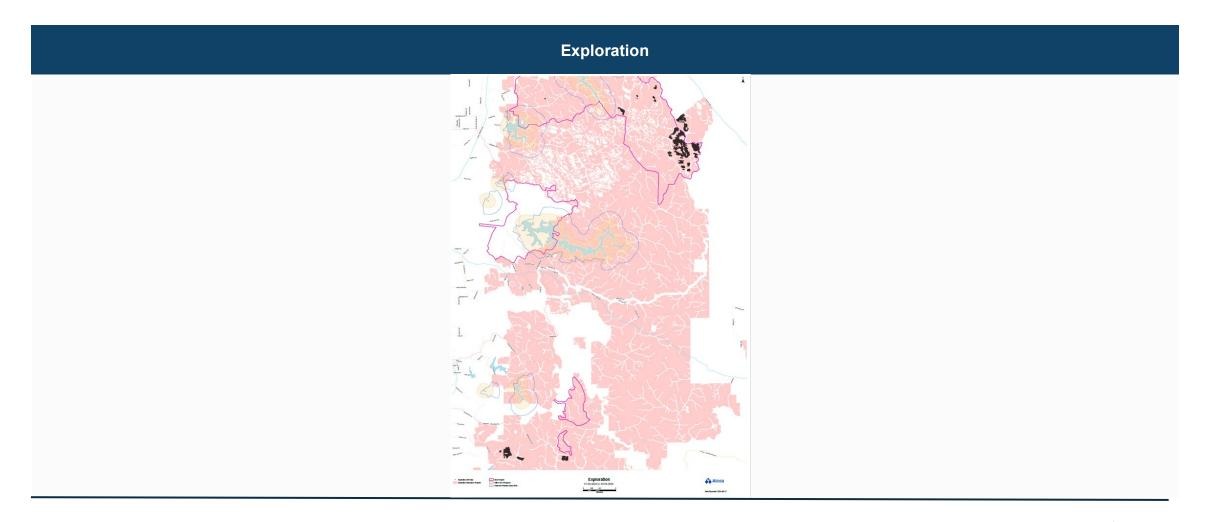
Appendix A – Monitoring Results

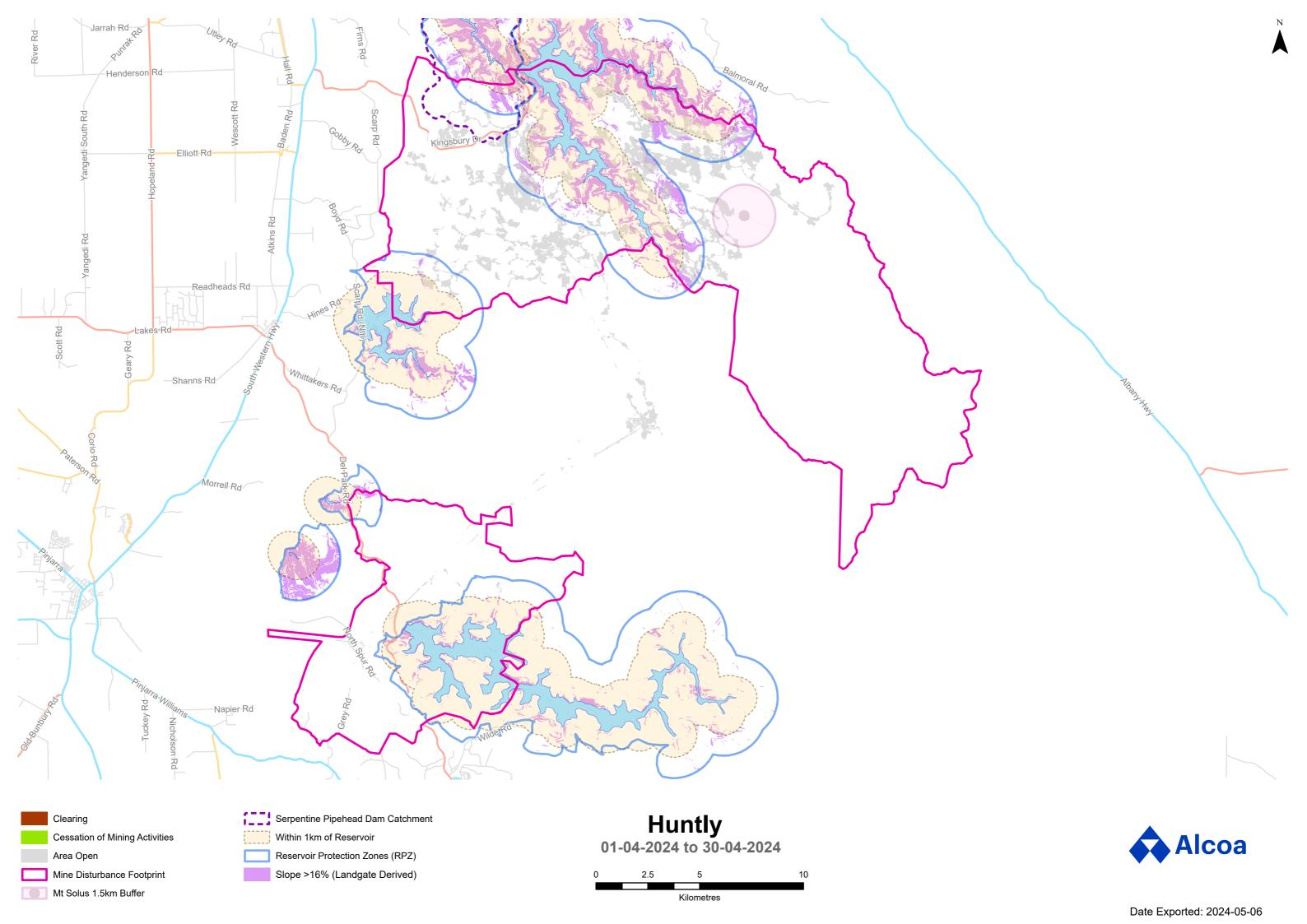




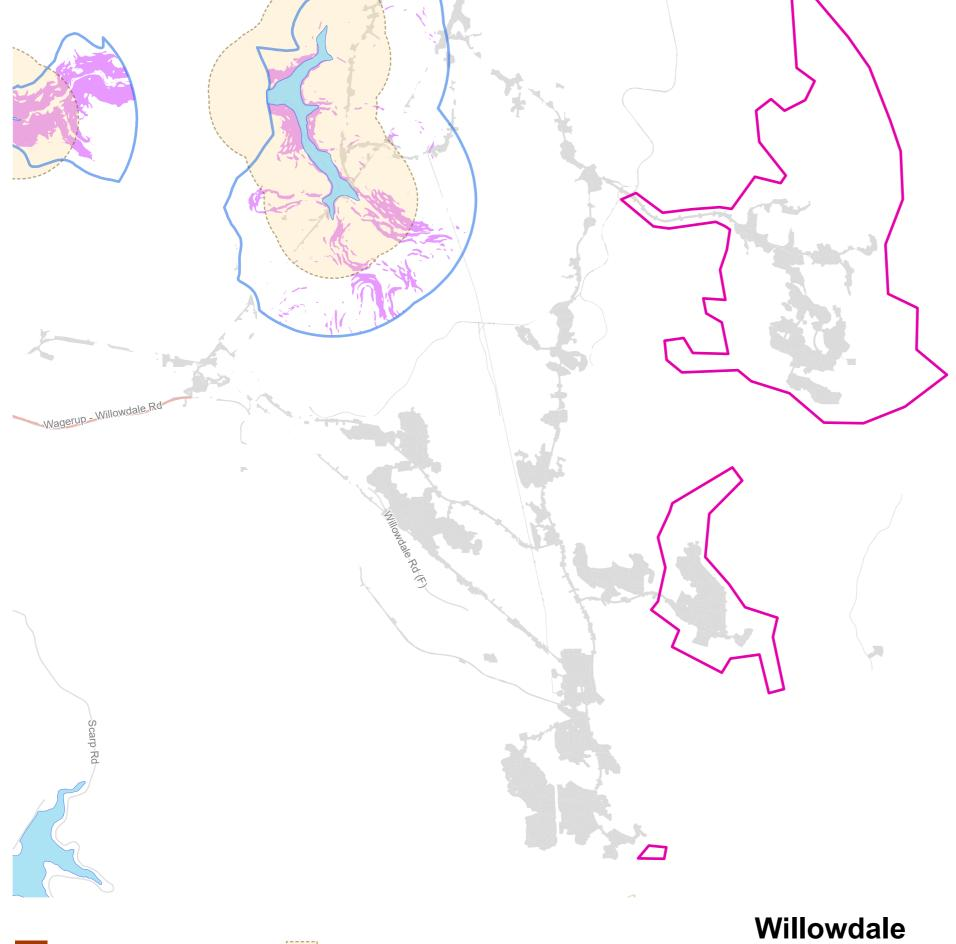
Appendix A – Monitoring Results



















Date Exported: 2024-05-06

